Parking Lot Locations:

On **North Brooksvale Road** (and Lock 12 Historical Park): one mile from intersection with Route 10. (43 parking spaces)

On **Cornwall Avenue:** .70 miles from intersection with Route 10, near Willow Street. Two lots on Cornwall Ave. (south: 27 parking spaces north: 19 parking spaces)

On **West Main Street**: .50 miles from intersection with Main Street. (12 parking spaces)

On **Jarvis Street**: .70 miles from intersection with Route 10. (68 parking spaces)

The entire trail is handicapped accessible with designated handicapped parking at all lots.

Explore the 1,500 acres of Town of Cheshire open space online at www.cheshirect.org

Cover Photo: Linear Trail at Lock 12. Photo and brochure by S. Simone ssimone@cheshirect.org
Cheshire Planning Department
Revised February 2019

The paved 7.45-mile Farmington canal linear trail extends from Mount Sanford Road to the Southington town line and provides recreational uses throughout the seasons, from walking, running, biking, inline skating to snow shoeing.

Restrooms and drinking fountains are available at the North Brooksvale Road and the West Main Street parking lots. The Jarvis Street restroom does not have running water.


Enjoy the many benches and picnic tables along the way!

Look for updates on the town's website: www.cheshirect.org

OPEN SUNRISE TO SUNSET

Linear Park is maintained by Cheshire Parks & Rec. 559 South Main Street 203-272-2743

Farmington Canal Linear Trail Map





Mount Sanford Road
Cheshire CT
To
Southington Town Line

Farmington Canal Heritage Trail

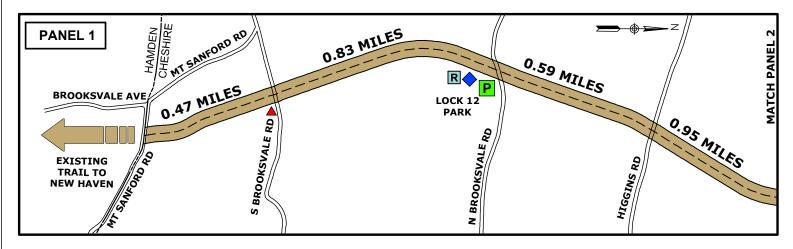


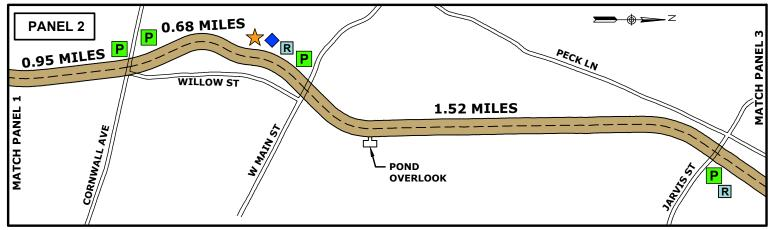


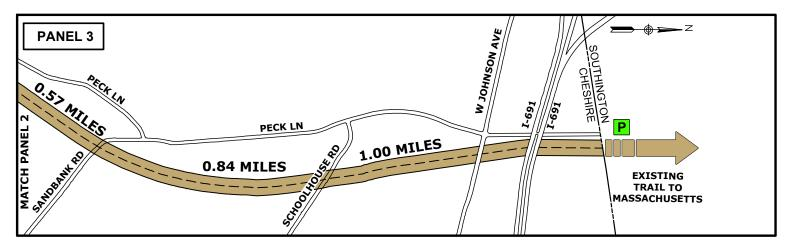












Map Legend



Water Fountain



Callbox



Bike Repair Station



Trail



Parking



Restrooms



Enjoy the many benches and picnic tables along the way!